

Major Road: RICHMOND ROAD

Minor Road: CEDAR AVE
Municipality: District of Saanich

File Name: Richmond Road And Cedar Avenue - February 2023.xlsx

**Location #:** TIN000153 **Count ID:** 2023030

Date: February 28, 2023

Day-of-week: Tuesday

Intersection Type: 3-leg
Signalized: No

Weather: Rain in morning, Partly cloudy, 5°

Vehicle Classification: Car, Trucks, Pedestrian, Bikes

Time of Day	Start	End	Duration
AM	07:30	09:30	02:00
MD	ı	•	ı
PM	14:00	18:00	04:00
Total	07:30	18:00	06:00

#### **Notes**

#### Comments

### Richmond Road And Cedar Avenue - February 20... - TMC

Tue Feb 28, 2023

Full Length (7:30 AM-9:30 AM, 2 PM-6 PM) All Classes (Motorcycles, Lights, Single-Unit Trucks, Articulated Trucks, Buses, Pedestrians, Bicycles on Road, Bicycles on Crosswalk)

All Movements

ID: 1045658, Location: 48.45598, -123.328127,

Site Code: TIN000153



# **McElhanney**

Provided by: McElhanney Kamloops 710 Laval Crescent, Kamloops, BC, V2C5P3, CA

Leg	Richmon	nd Rd				Sidewalk	Only	Richmon	d Rd				Cedar Av	re			
Direction	Southboo	und				Westboun	-	Northbou	ınd				Eastboun	d			
Time	R	Т	U	Арр	Ped*	Арр	Ped*	Т	L	U	App	Ped*	R	L	U <b>A</b> j	pp Ped	k Int
2023-02-28 7:30AM	0	68	0	68	0	0	0	42	0	0	42	0	0	0	0	0	1 110
7:45AM	0	103	0	103	0	0	0	40	0	0	40	0	0	0	0	0	1 143
Hourly Total	. 0	171	0	171	0	0	0	82	0	0	82	0	0	0	0	0 :	2 <b>53</b>
8:00AM	. 0	85	0	85	0	0	1	40	0	0	40	0	0	0	0	0	125
8:15AM	1	86	0	87	0	0	2	64	1	0	65	0	0	0	0	0	1 152
8:30AM	0	73	0	73	0	0	0	48	1	0	49	0	0	0	0	0	122
8:45AM	0	63	0	63	3	0	0	44	0	0	44	0	0	0	0	0 (	107
Hourly Total	. 1	307	0	308	3	0	3	196	2	0	198	0	0	0	0	0	1 <b>506</b>
9:00AM	0	47	0	47	0	0	0	41	0	0	41	0	0	0	0	0	88
9:15AM	1	43	0	44	0	0	1	33	1	0	34	0	1	0	0	1	2 <b>79</b>
9:30AM	0	0	0	0	0	0	0	0	0	0	0	0	0	0	0	0	0
Hourly Total	. 1	90	0	91	0	0	1	74	1	0	75	0	1	0	0	1	2 <b>167</b>
2:00PM	3	62	0	65	1	0	0	89	1	0	90	0	0	0	0	0 :	155
2:15PM	0	87	0	87	2	0	1	71	3	0	74	0	0	0	0	0 :	<b>161</b>
2:30PM	2	74	0	76	0	0	0	62	1	0	63	0	0	1	0	1 :	2 <b>140</b>
2:45PM	3	86	0	89	0	0	2	70	2	0	72	0	1	0	0	1	162
Hourly Total	. 8	309	0	317	3	0	3	292	7	0	299	0	1	1	0	2	618
3:00PM	3	96	0	99	0	0	0	84	4	0	88	0	3	3	0	6	4 <b>193</b>
3:15PM	2	90	0	92	1	0	0	99	2	0	101	0	0	2	0	2	1 <b>195</b>
3:30PM	1	98	0	99	0	0	0	98	0	0	98	0	1	4	0	5	5 202
3:45PM	6	81	0	87	1	0	0	100	3	0	103	0	0	1	0	1	1 191
Hourly Total	. 12	365	0	377	2	0	0	381	9	0	390	0	4	10	0	<b>14</b> 1:	1 <b>781</b>
4:00PM	3	76	0	79	1	0	0	106	4	0	110	0	2	2	0	4	2 <b>193</b>
4:15PM	2	95	0	97	0	0	0	111	1	0	112	0	0	0	0	0	5 <b>209</b>
4:30PM	1	100	0	101	0	0	1	94	5	0	99	0	1	1	0	2	2 <b>202</b>
4:45PM	3	90	0	93	0	0	2	99	2	0	101	0	0	1	0	1 :	2 <b>195</b>
Hourly Total	. 9	361	0	370	1	0	3	410	12	0	422	0	3	4	0	7 13	2 <b>799</b>
5:00PM	0	96	0	96	0	0	0	84	2	0	86	0	1	0	0	1 :	2 <b>183</b>
5:15PM	1	69	0	70	1	0	0	95	2	0	97	0	0	0	0	0	5 <b>167</b>
5:30PM	4	55	0	59	0	0	0	81	3	0	84	0	0	0	0	0 :	2 <b>143</b>
5:45PM		69	0	70	0		0	69	0		69	0	2	0	0		7 <b>141</b>
Hourly Total		289	0	295	1	0	0	329	7	0	336	0	3	0	0	<b>3</b> 10	6 <b>34</b>
6:00PM	0	0	0	0	0	0	0	0	0	0	0	0	0	0	0	0	0
Hourly Total	. 0	0	0	0	0	0	0	0	0	0	0	0	0	0	0	0	0
Total		1892	0	1929	10	0	10	1764	38		1802	0	12	15		<b>27</b> 5.	<b>3758</b>
% Approach	1.9%	98.1%	0%	-	-	-	-	97.9%	2.1%	0%	-	-	44.4%	55.6% 0	%	-	-
% Total	1.0%	50.3%	0%	51.3%	-	0%	-	46.9%	1.0%	0%	48.0%	-	0.3%	0.4% 0	% <b>0.7</b>	%	
Motorcycles	0	3	0	3	-	0	-	1	0		1	-	0		0	0	- 4
% Motorcycles	0%	0.2%		0.2%	-	-	-	0.1%	0%	0%	0.1%	-	0%	0% 0'		%	- 0.1%
Lights	36	1834	0	1870	-	0	-	1703	37	0	1740	-	12	15	0 :	27	- 3637
% Lights	97.3%	96.9%		96.9%	-	-	-	96.5%	97.4%		96.6%	-	100%	100% 0		%	- 96.8%
Single-Unit Trucks	0	7	0	7	-	0	-	10	0	0	10	-	0	0	0	0	- 17
% Single-Unit Trucks		0.4%	0%	0.4%	-	-	-	0.6%	0%	0%	0.6%	-	0%	0% 0	% 0	%	- 0.5%
Articulated Trucks	-	0	0	0	-	0	-	0	0		0	-	0		0	0	- 0
% Articulated Trucks	0%	0%	0%	0%	-	-	-	0%	0%	0%	0%	-	0%	0% 0	% 0	%	- 0%
Buses	0	45	0	45	-	0	-	39	1	0	40	-	0	0	0	0	- 85
% Buses		2.4%		2.3%	-	-	-	2.2%	2.6%		2.2%	-	0%	0% 0		%	- 2.3%
Bicycles on Road	-	3			-	0	-	11	0		11	-	0		0	0	- 15
% Bicycles on Road	2.7%	0.2%	0%	0.2%	-	-	-	0.6%	0%	0%	0.6%	-	0%	0% 0	% 0	%	- 0.4%

Leg	Richmond Rd Sic					Sidewalk	Only	Richmond Rd	Cedar Ave									
Direction	Southbound	i				Westboun	d	Northbound					Eastbound					
Time	R	T	U	App	Ped*	Арр	Ped*	T	L	U	App	Ped*	R	L	U	App	Ped*	Int
Pedestrians	-	-	-	-	10	-	10	-	-	-	-	0	-	-	-	-	53	
% Pedestrians	-	-	-	-	100%	-	100%	-	-	-	-	-	-	-	-	-	100%	-
Bicycles on Crosswalk	-	-	-	-	0	-	0	-	-	-	-	0	-	-	-	-	0	
% Bicycles on Crosswalk	-	-	-	-	0%	-	0%	-	-	-	-	-	-	-	-	-	0%	-

<sup>\*</sup>Pedestrians and Bicycles on Crosswalk. L: Left, R: Right, T: Thru, U: U-Turn

### Richmond Road And Cedar Avenue - February

20... - TMC

Tue Feb 28, 2023 Full Length (7:30 AM-9:30 AM, 2 PM-6 PM) All Classes (Motorcycles, Lights, Single-Unit Trucks, Articulated Trucks, Buses, Pedestrians, Bicycles on Road, Bicycles on Crosswalk)

All Movements

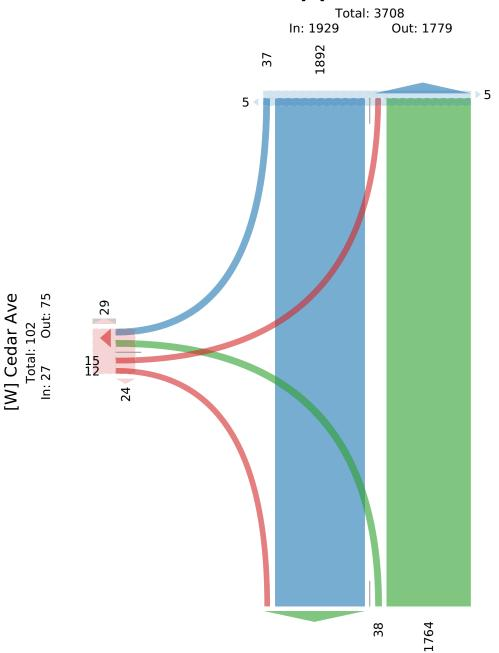
ID: 1045658, Location: 48.45598, -123.328127, Site

Code: TIN000153

# McElhanney

Provided by: McElhanney Kamloops 710 Laval Crescent, Kamloops, BC, V2C5P3, CA

### [N] Richmond Rd





ď

Out: 1904 In: 1802 Total: 3706 [S] Richmond Rd

3 of 7

### Richmond Road And Cedar Avenue - February 20... - TMC

Tue Feb 28, 2023 AM Peak (7:45 AM - 8:45 AM) All Classes (Motorcycles, Lights, Single-Unit Trucks, Articulated Trucks, Buses, Pedestrians, Bicycles on Road, Bicycles on Crosswalk) All Movements

ID: 1045658, Location: 48.45598, -123.328127,

Site Code: TIN000153



## McElhanney

Provided by: McElhanney Kamloops 710 Laval Crescent, Kamloops, BC, V2C5P3, CA

Leg	Richmon	ıd Rd				Sidewalk C	nly	Richmond	l Rd				Ceda	r Ave				
Direction	Southbou	ınd				Westbound		Northbou	nd				Eastb	ound				
Time	R	T	U	App	Ped*	App	Ped*	Т	L	U	App	Ped*	R	L	U	App	Ped*	Int
2023-02-28 7:45AM	0	103	0	103	0	0	0	40	0	0	40	0	0	0	0	0	1	143
8:00AM	0	85	0	85	0	0	1	40	0	0	40	0	0	0	0	0	0	125
8:15AM	1	86	0	87	0	0	2	64	1	0	65	0	0	0	0	0	1	152
8:30AM	0	73	0	73	0	0	0	48	1	0	49	0	0	0	0	0	0	122
Total	1	347	0	348	0	0	3	192	2	0	194	0	0	0	0	0	2	542
% Approach	0.3%	99.7%	0%	_	-	-	-	99.0%	1.0%	0%	_	-	0%	0%	0%	-	-	-
% Total	0.2%	64.0%	0%	64.2%	-	0%	-	35.4%	0.4%	0%	35.8%	-	0%	0%	0%	0%	-	-
PHF	0.250	0.848	-	0.850	-	-	-	0.750	0.500	-	0.746	-	-	-	-	-	-	0.890
Motorcycles	0	0	0	0	-	0	-	0	0	0	0	-	0	0	0	0	-	0
% Motorcycles	0%	0%	0%	0%	-	-	-	0%	0%	0%	0%	-	0%	0%	0%	-	-	0%
Lights	1	341	0	342	-	0	-	183	2	0	185	-	0	0	0	0	-	527
% Lights	100%	98.3%	0%	98.3%	-	-	-	95.3%	100%	0%	95.4%	-	0%	0%	0%	-	-	97.2%
Single-Unit Trucks	0	0	0	0	-	0	-	1	0	0	1	-	0	0	0	0	-	1
% Single-Unit Trucks	0%	0%	0%	0%	-	-	-	0.5%	0%	0%	0.5%	-	0%	0%	0%	-	-	0.2%
Articulated Trucks	0	0	0	0	-	0	-	0	0	0	0	-	0	0	0	0	-	0
% Articulated Trucks	0%	0%	0%	0%	-	-	-	0%	0%	0%	0%	-	0%	0%	0%	-	-	0%
Buses	0	5	0	5	-	0	-	8	0	0	8	-	0	0	0	0	-	13
% Buses	0%	1.4%	0%	1.4%	-	-	-	4.2%	0%	0%	4.1%	-	0%	0%	0%	-	-	2.4%
Bicycles on Road	0	1	0	1	-	0	-	0	0	0	0	-	0	0	0	0	-	1
% Bicycles on Road	0%	0.3%	0%	0.3%	-	-	-	0%	0%	0%	0%	-	0%	0%	0%	-	-	0.2%
Pedestrians	-	-	-	-	0	-	3	-	-	-	-	0	-	-	-	-	2	
% Pedestrians	-	-	-	-	-	-	100%	-	-	-	-	-	-	-	-	-	100%	-
Bicycles on Crosswalk	-	-	-	-	0	-	0	-	-	-	-	0	-	-	-	-	0	
% Bicycles on Crosswalk	-	-	-	-	-	-	0%	-	-	-	-	-	-	-	-	-	0%	-

<sup>\*</sup>Pedestrians and Bicycles on Crosswalk. L: Left, R: Right, T: Thru, U: U-Turn

### Richmond Road And Cedar Avenue - February

20... - TMC

Tue Feb 28, 2023 AM Peak (7:45 AM - 8:45 AM) All Classes (Motorcycles, Lights, Single-Unit Trucks, Articulated Trucks, Buses, Pedestrians, Bicycles on Road, Bicycles on Crosswalk)

All Movements

ID: 1045658, Location: 48.45598, -123.328127, Site

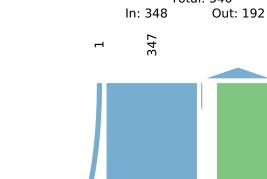
Code: TIN000153

## McElhanney

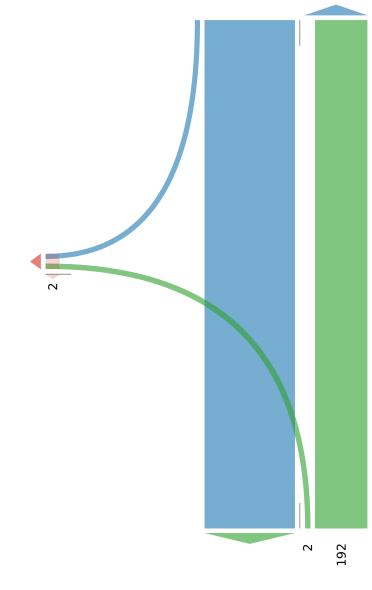
Provided by: McElhanney Kamloops 710 Laval Crescent, Kamloops, BC, V2C5P3, CA

#### [N] Richmond Rd

Total: 540



[W] Cedar Ave



Out: 347 In: 194 Total: 541 [S] Richmond Rd [E] Sidewalk Only

### Richmond Road And Cedar Avenue - February 20... - TMC

Tue Feb 28, 2023

PM Peak (4 PM - 5 PM) - Overall Peak Hour All Classes (Motorcycles, Lights, Single-Unit Trucks, Articulated Trucks, Buses, Pedestrians, Bicycles on Road, Bicycles on Crosswalk)

All Movements

ID: 1045658, Location: 48.45598, -123.328127,

Site Code: TIN000153



### **McElhanney**

Provided by: McElhanney Kamloops 710 Laval Crescent, Kamloops, BC, V2C5P3, CA

Leg	Richmo	nd Rd				Sidewalk (	Only	Richmon	d Rd				Cedar Av	re				
Direction	Southbo	ound				Westboun	d	Northboι	ınd				Eastboun	d				
Time	R	T	U	Арр	Ped*	Арр	Ped*	Т	L	U	App	Ped*	R	L	U	App	Ped*	Int
2023-02-28 4:00PM	3	76	0	79	1	0	0	106	4	0	110	0	2	2	0	4	2	193
4:15PM	2	95	0	97	0	0	0	111	1	0	112	0	0	0	0	0	6	209
4:30PM	1	100	0	101	0	0	1	94	5	0	99	0	1	1	0	2	2	202
4:45PM	3	90	0	93	0	0	2	99	2	0	101	0	0	1	0	1	2	19
Total	9	361	0	370	1	0	3	410	12	0	422	0	3	4	0	7	12	799
% Approach	2.4%	97.6%	0%	-	-	-	-	97.2%	2.8%	0%	-	-	42.9%	57.1%	0%	-	-	
% Total	1.1%	45.2%	0%	46.3%	-	0%	-	51.3%	1.5%	0%	52.8%	-	0.4%	0.5%	0%	0.9%	-	
PHF	0.750	0.903	-	0.916	-	-	-	0.921	0.600	-	0.940	-	0.375	0.500	-	0.438	-	0.955
Motorcycles	0	1	0	1	-	0	-	0	0	0	0	-	0	0	0	0	-	
% Motorcycles	0%	0.3%	0%	0.3%	-	-	-	0%	0%	0%	0%	-	0%	0%	0%	0%	-	0.1%
Lights	9	350	0	359	-	0	-	400	12	0	412	-	3	4	0	7	-	778
% Lights	100%	97.0%	0%	97.0%	-	-	-	97.6%	100%	0%	97.6%	-	100%	100%	0%	100%	-	97.4%
Single-Unit Trucks	0	1	0	1	-	0	-	2	0	0	2	-	0	0	0	0	-	:
% Single-Unit Trucks	0%	0.3%	0%	0.3%	-	-	-	0.5%	0%	0%	0.5%	-	0%	0%	0%	0%	-	0.4%
Articulated Trucks	0	0	0	0	-	0	-	0	0	0	0	-	0	0	0	0	-	(
% Articulated Trucks	0%	0%	0%	0%	-	-	-	0%	0%	0%	0%	-	0%	0%	0%	0%	-	0%
Buses	0	9	0	9	-	0	-	7	0	0	7	-	0	0	0	0	-	16
% Buses	0%	2.5%	0%	2.4%	-	-	-	1.7%	0%	0%	1.7%	-	0%	0%	0%	0%	-	2.0%
Bicycles on Road	0	0	0	0	-	0	-	1	0	0	1	-	0	0	0	0	-	1
% Bicycles on Road	0%	0%	0%	0%	-	-	-	0.2%	0%	0%	0.2%	-	0%	0%	0%	0%	-	0.1%
Pedestrians	-	-	-	-	1	-	3	-	-	-	-	0	-	-	-	-	12	
% Pedestrians	-	-	-	-	100%	-	100%	-	-	-	-	-	-	-	-	-	100%	
Bicycles on Crosswalk	-	-	-	-	0	-	0	-		-	-	0	-	-	-	-	0	
% Bicycles on Crosswalk	-	-	-	-	0%	-	0%	-	-	-	-	-	-	-	-	-	0%	

<sup>\*</sup>Pedestrians and Bicycles on Crosswalk. L: Left, R: Right, T: Thru, U: U-Turn

### Richmond Road And Cedar Avenue - February

20... - TMC

Tue Feb 28, 2023

PM Peak (4 PM - 5 PM) - Overall Peak Hour All Classes (Motorcycles, Lights, Single-Unit Trucks, Articulated Trucks, Buses, Pedestrians, Bicycles on Road, Bicycles on Crosswalk) All Movements

ID: 1045658, Location: 48.45598, -123.328127, Site

Code: TIN000153

[W] Cedar Ave

Total: 28 In: 7 Out: 21



## McElhanney

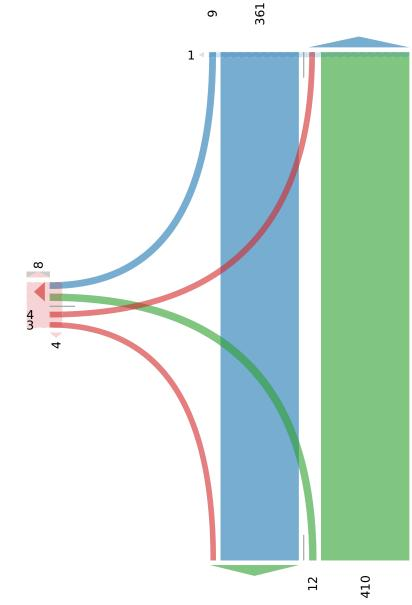
Provided by: McElhanney Kamloops 710 Laval Crescent, Kamloops, BC, V2C5P3, CA

#### [N] Richmond Rd

Total: 784

In: 370 Out: 414





Out: 364 In: 422 Total: 786

[S] Richmond Rd

[E] Sidewalk Only